

ISO/IEC JTC 1/SC 24/WG 8 "Environmental representation" Convenorship: BSI Convenor: Mamaghani Farid Mr



Update on RIEDP Products and Standards

Document type	Related content	Document date	Expected action
Meeting / Working documents for discussion	Meeting: <u>VIRTUAL 19 Jul 2021</u>	2022-01-24	INFO by 2021-07-19

Description

Update on RIEDP Products and Standards

Update on RIEDP Products and Standards

(Reuse and Interoperation of Environmental Data and Processes)



Update to ISO/IEC JTC 1/SC 24 / WG 8 19 July2021 Farid Mamaghani (farid@sedris.org) Jean-Louis Gougeat (jlgougeat@sogitec.fr)

Topics

- RIEDP Vision and Goal
- Background and Problems Addressed by RIEDP
- RIEDP Products
- RIEDP Concepts and Standards
- RIEDP and SEDRIS Similarities and Differences
- Conclusion
- Backup Requirements, Database Creation Process, Future Trends

RIEDP : Reuse and Interoperation of Environmental Data and Processes

RIEDP Presentation

19 July 2021

RIEDP Vision and Goal

Vision:

With minimal changes or effort, use popular GIS and simulation source data formats to share and exchange simulation data products

Goal:

Standardize the rules, methods, and semantics for sharing data from key stages of the <u>simulation database generation</u> <u>process</u>, while leveraging (those) existing source data formats commonly used in GIS and simulation applications



Background and Problems Addressed by RIEDP

Challenges

- Environmental data products are widely used in stand-alone or networked M&S applications, including visualization, training, analysis, rehearsal, testing (using traditional, VR, or AR visualizations)
- The process of building simulation environmental data products (or databases) requires various types of source data, including (but not limited to) data in popular GIS formats
- Variations and different parameters used in the databases building process can significantly impact the interoperability of the simulation systems that use these databases
- Semantics of the content in these formats are not always uniform or standardized

RIEDP solution

- RIEDP provides a standardized terrain data generation process model that can be used as a reference, and identifies the stages from which data can be shared
- RIEDP defines standard rules, methods, and semantics for sharing the content using data formats that are common/popular today

RIEDP Products

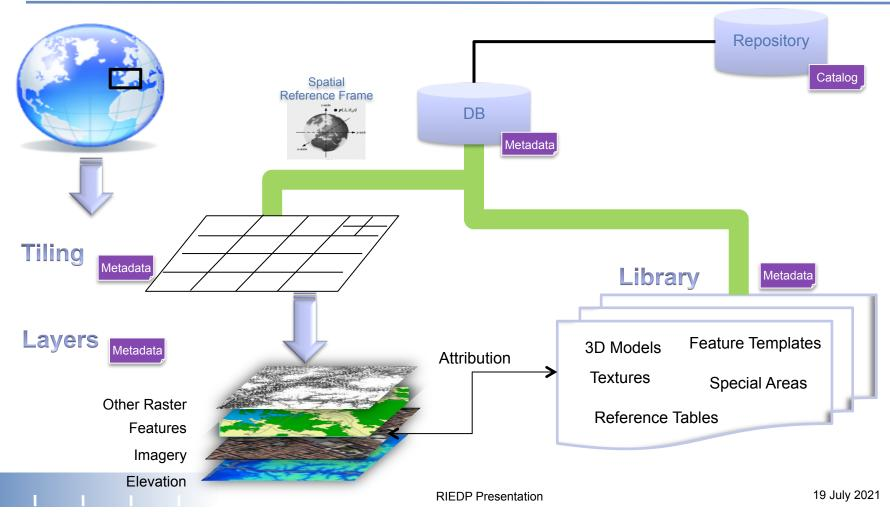
RIEDP Data Model Foundations

- Published in 2018 as SISO-GUIDE-007 (235 page specification)
- Formalizes the high-level process, and the associated data flow stages and tasks, used in the creation of environmental databases for Modeling and Simulation (M&S) – the Reference Process Model (RPM)
- Provides a reference data model for expressing the data produced through that process the Reference Abstract Data Model (RADM), and
- Specifies the organization of RIEDP-compliant data and metadata on media
- Uses concepts from the DRM and specific parts of the SRM

RIEDP Detailed Features Description

- Currently in development
- Specifies the concepts related to the semantics of RIEDP data associated with:
 - Geomatic objects (commonly referred to as features) and their characteristics (commonly referred to as attributes);
 - Organizing and arranging data and content; and
 - Processing of the data.
- Uses EDCS as well as DRM concepts

Main Concepts Associated with Terrain/Envrionmental Data Generation



Key Topics and Problems in Database Sharing

When reusing data from a partner, you need to know

- How the database was built
- How the database is represented
- How the database is spatially referenced
- How the database is structured
- How the database is organized on the media
- How well the database conforms to Standards
- Information about the data product

- \rightarrow Tasks performed or not
- → Conceptual Model
- → Spatial Reference Model
- \rightarrow Physical data model
- → Files/Folders/Hierarchies
- \rightarrow Compliance & Profiles
- → Metadata

No existing solution fully satisfies <u>ALL</u> of these requirements

RIEDP Concepts and Standards

RIEDP effort has:

- Identified/selected an initial set of common source formats
- Developed a Reference Process Model (RPM)
- Developed rules, methods, and semantics for expressing and sharing the data, which includes:
 - A Reference Abstract Data Model (RADM)
 - Innovative metadata storage methods
 - Rules for data organization
 - Set of Profiles for sharing application-specific data products
 - Definition of environmental/terrain objects and their characteristics, including material characteristics for different sensor models and different fidelities
 - Process-related attributes to support data sharing



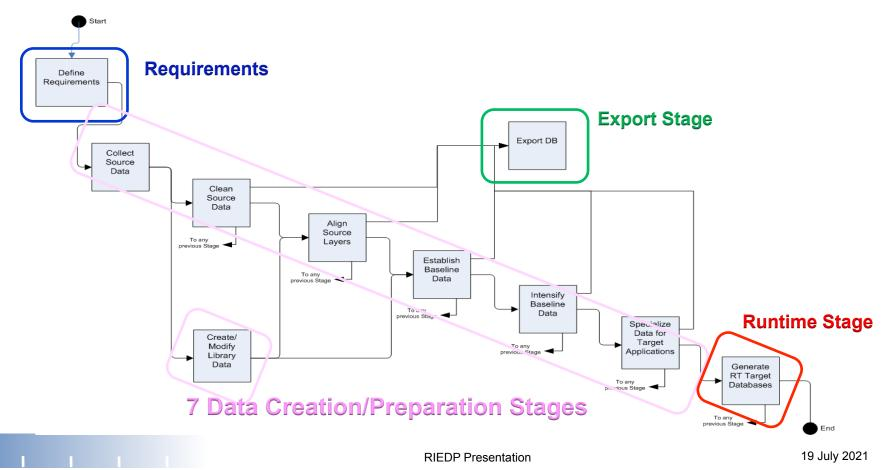
RIEDP Concepts and Standards (cont.)

Within SISO's RIEDP Product Development Group, the work is embodied in two standardization products:

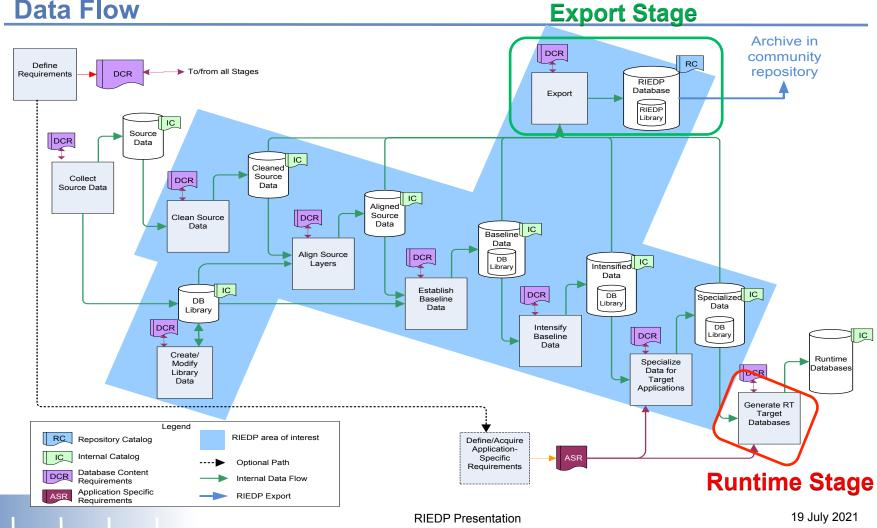
- Product 1 RIEDP Data Model Foundations with two coupled parts:
 - Reference Process Model (RPM)
 - High Level model of the database generation process
 - Reference Abstract Data Model (RADM)
 - Database concepts and principles for Tiles, Layers, Library, Spatial Reference, Relationships, Metadata, ...
 - RADM leverages the SEDRIS DRM concepts and uses the SRM
- Product 2 RIEDP Detailed Features description:
 - Identification for geo-specific object instances and templates (features, 3D objects, textures) within the Library, and the linkage between instances and templates
 - Dictionary for feature and attribute semantics, and mapping with existing dictionaries
 - Specifies list of features, attributes, attribution rules (feature-attribute relations), range values, ... (EDCS used)

RIEDP Reference Process Model (RPM) Process Flow

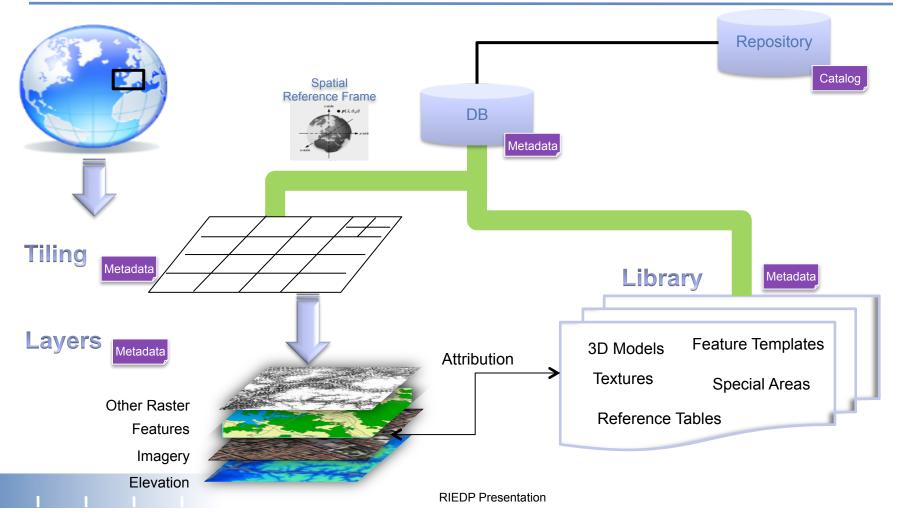
Typical Generation Process for a Database



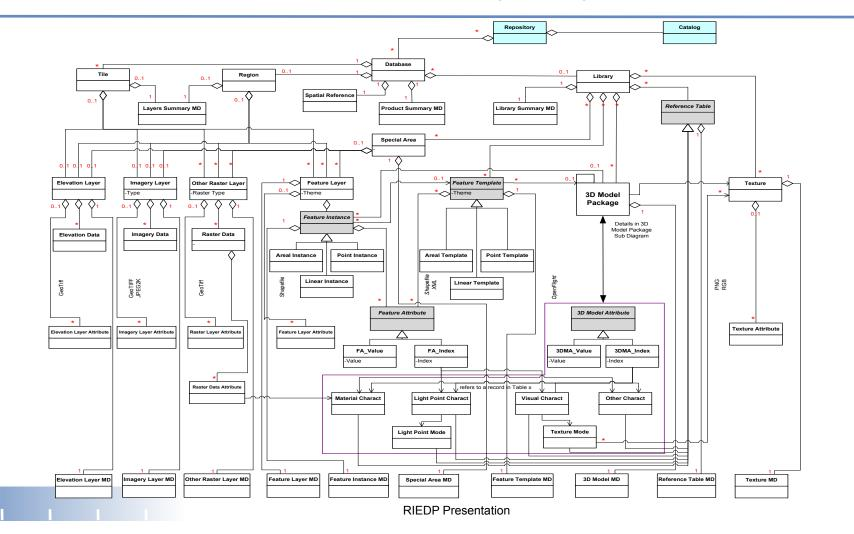
RIEDP Reference Process Model (RPM) Data Flow

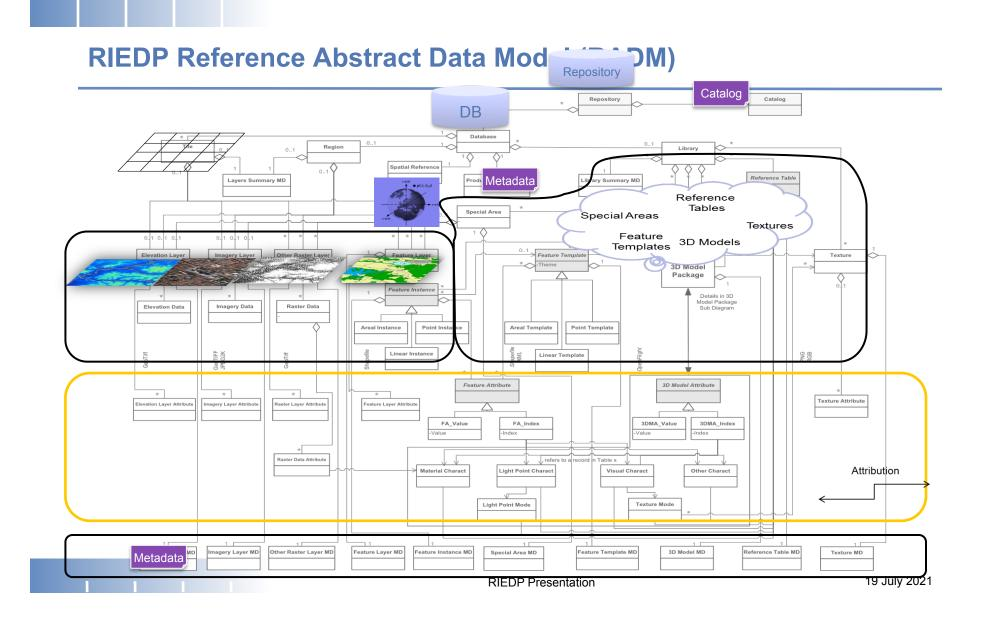


RIEDP Reference Abstract Data Model (RADM) Main Components (conceptual)



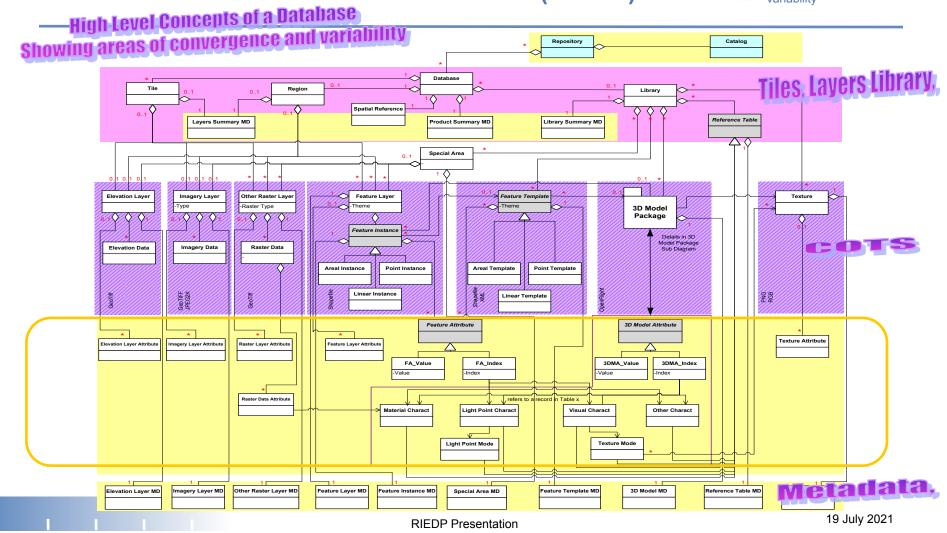
RIEDP Reference Abstract Data Model (RADM)



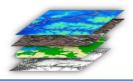


RIEDP Reference Abstract Data Model (RADM)

ConvergenceCommon formatVariability







3D Models	Feature Templates]		
Textures	Special Areas			
Reference Tables				

The data formats required for RIEDP-compliant data exchange:

- **GeoTIFF** (revision 1.0 October 1995), for Terrain Elevation data.
- Shapefile (ESRI technical description White Paper July 1998), for instances, and possibly for classes of Terrain Features and Vector data.
- GeoTIFF (revision 1.0 October 1995) or JPEG 2000 (ISO/IEC 15444 Part 1) for Terrain Imagery data, as well as other raster-based data.
- OpenFlight (version 16.0 or higher), for 3D models, both natural and man-made, placed on the terrain or dynamically included in the environment.
- PNG (ISO/IEC 15948:2004), SGI RGB or SGI RGBA, image formats for texture maps, used in portraying object surfaces and some terrain surfaces.
- In addition, XML (and associated XML schema) is used to provide those RIEDP-required data that is not supported through the above formats.

NOTE :

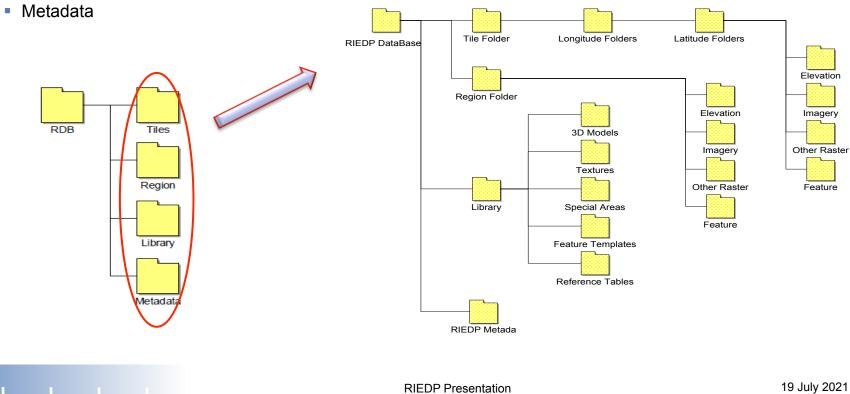
• RIEDP does NOT impose RIEDP-required Formats for use within a Data Producer's internal Processes



RIEDP Data Organization

Physical Organisation on the Media

- Layers in Tiles or Region Folder
- Library

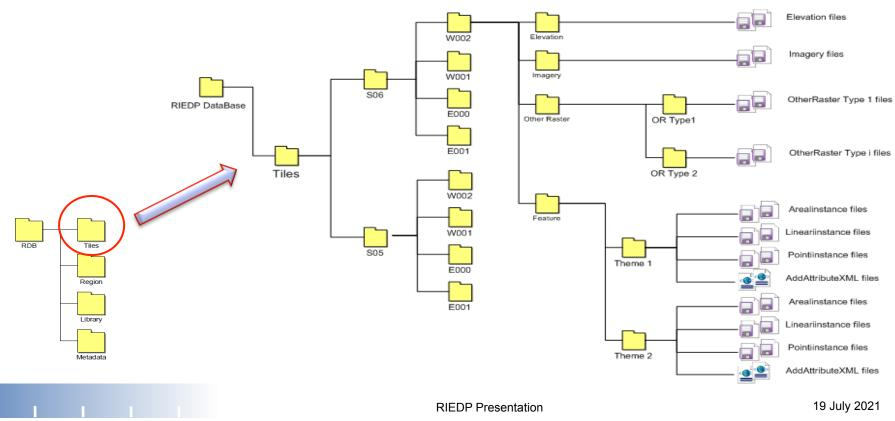


RIEDP Data Organization

Details of Tiles Folders

Tiling Example

Area : S06W002 – S05E001

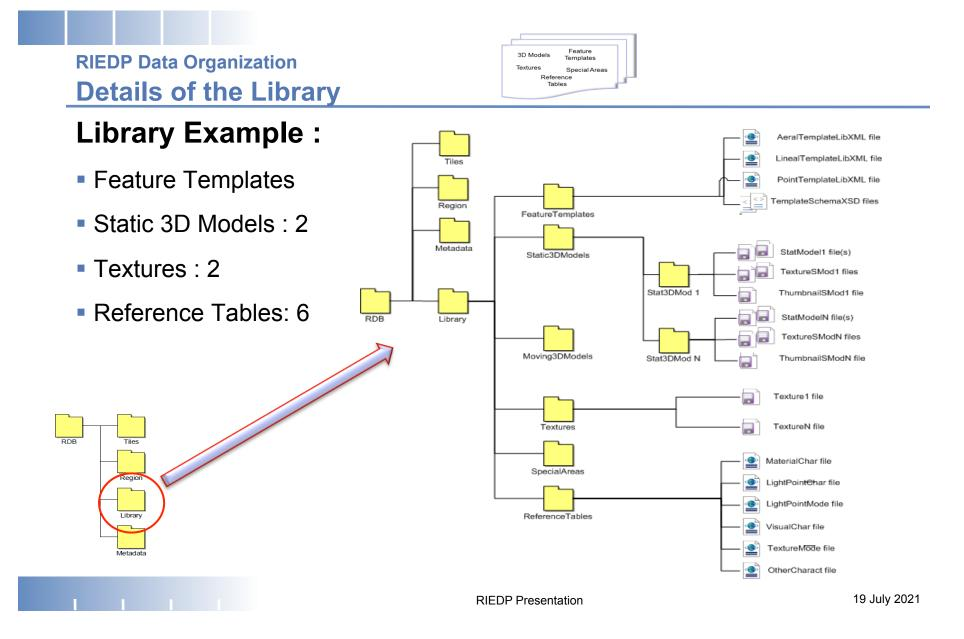


w002-w001-- S04

S06

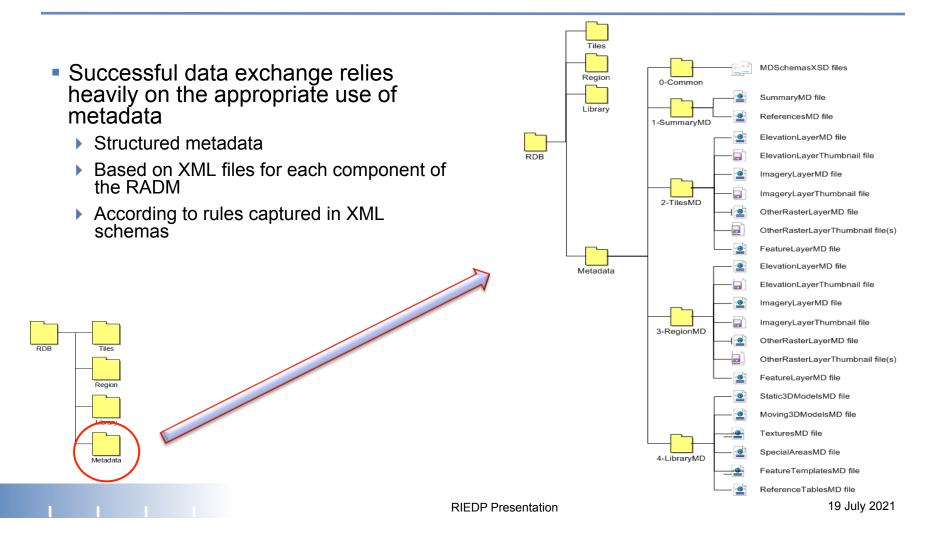
E000---E001--

E002



Metadata

RIEDP Metadata - Organization



RIEDP Metadata - Examples

Metadata

XML file for Elevation

<?xml version="1.0" encoding="UTF-8" standalone="true"?> < ElevationLaverMetadata xsi:noNamespaceSchemaLocation = ".../O-Commo - <WholeLaver> <WholeLayerMD> <Description>Description of the Layer</Description> <Provider>Name of the Provider</Provider> <License>Conditions of the License</License> <Security>Unprotected</Security> <Date>2017-04-22</Date> <Ouality>Medium</Ouality> <Resolution>0,5 m</Resolution> <Thumbnail>Thumbnail.file</Thumbnail> </WholeLayerMD> </WholeLayer> <TileExcepts> <Except> <List>Tile1;Tile2</List> <ExceptTileMD> <Description>Description1</Description> <Provider>Provider</Provider> <License>License</License> <Security>Unprotected</Security> <Date>2017-04-22</Date> <Quality>Medium</Quality> <Resolution>0,5 m</Resolution> </ExceptTileMD> </Except> <Except> <List>Tile1;Tile3</List> <ExceptTileMD>

Associated XML Schema

1 <?xml·version="1.0" encoding="utf-8"?>

2 Exs:schema xmlns:xs="http://www.w3.org/2001/XMLSchema" attributeFormDefault="u

<!--**

4

5

6 7

- <!--Déclarations-->
- <!--*************
- 8 <xs:include schemaLocation="Declarations.xsd"/>
- 9

- 13 <xs:element_name="ElevationLayerMetadata">
- 14 🖂 | <xs:complexType>
- 15 🖂 (<xs:sequence>
- 16 🖂 🛛 <xs:element name="WholeLayer">
- 17 ⊡
 <xs:complexType>

 18 ⊡
 <xs:sequence>
- 20 </xs:sequence>
- 21 </xs:complexType>
- 22 </xs:element>
- 24 E <s:complexType>
- 25 ⊟ <xs:sequence>
- 26 🖂 🔢 Section and Section 26 S
- 27 🖂 🔤 <xs:complexType>
- 30 <s:element name="ExceptTileMD" type="typeSimpleRasterLayer"/>
- 31 </xs:sequence>
- 32 </xs:complexType>
- 33 </r>
- 34
 </xs:sequence>

 35
 </xs:complexType>
- 36 </xs.complex type>
- 51 </xs:sequence>
- 52
- 53 </xs:element>
- 54 ^L</xs:schema>





RIEDP Profiles



- RIEDP-compliant Data Products shall conform to one of the RIEDP Profiles
- A Profile specifies:
 - A stage in the RPM
 - Mandatory and Optional Data in accordance with the RADM

	Profile		Profiles name	Basic Ola	Contract and	librar.co	Mu	Sheeton.	Fedures, Baseline	Parter of the of	Gounda and Andreas	Misson, Carlon Rena	Automatic Ting	Lisual Re-	Lisual realing	and
			Profiles Id	1-BCP	2-BAP	3-LOP	4-BBP	5-SBP	6-FMP	7-RMP	8-GMRP	9-MCP	10-ARP	11-VRP	12-VRIP	· · · · · · · · · · · · · · · · · · ·
•		ges	Clean Source Data	~												home
	5	ing Sta	Align Source Layers		~											The second secon
	RPM		Establish Baseline Data			×	~	×								
	-	통	Intensify Baseline Data					×	~	✓	~	✓	~	~	~	
		ă	Specialize Data for Target Application					 Image: A set of the set of the	~	 Image: A second s	~	 Image: A second s	~	~	~	
·				_												
		8	Product Summary Metadata	R	R	R	R	R	R	R	R	R	R	R	R	
			Spatial Reference	R	R	-	R	Ri1	R	R	R	R	R	R	R	
		-	Layers Summary Metadata	R	R	-	R	Ri2	R	R	R	R	R	R	R	
		Region	Elevation	-		-	R	R=1*	R	R	R	R	R	R	R	
		8	Imagery	R>=1	R>=2	-	R		-	R	-	R	0	-	R	
	Σ	Tile/	Other Raster			-	0		-	-	0	0	0	0	0	
	RADM	F	Feature instance			-	R		R	-	R	R	R	R	R	
			Library Summary Metadata	-	-	R	R	Ri2	Ri2	-	Ri2	Ri2	Ri2	R	R	
		>	3D Model	-	-		R		-	-	0	-	0	R	R	
		Library	Texture	-	-		R		-	-	-	-	-	R	R	and and a second finite and finit
		3	Special Area	-	-	R>=1	0	R>=1*	-	-	0	0	0	0	0	
			Feature Template	-	-		Ri3		Ri3	-	Ri3	Ri3	Ri3	R	R	
•			Reference Table	-	-		Ri4		Ri4	-	Ri4	Ri4	Ri4	R	R	

RIEDP leverages/reuses existing Standards

Use resources from existing standards (SISO, ISO, NATO, OGC, IEEE)

- Specification of Geographical Information (OGC, IEEE)
- Specification of Entity Identification (SISO SWG Enumerations)
- Specification of Position and Orientation Data (ISO/IEC SEDRIS/SRM)
- Identification of Objects / Features and their Attributes (ISO/IEC SEDRIS/EDCS)
- Definition of a Representation Model of the Environment (ISO/IEC SEDRIS/DRM)
- Specification of Metadata (ISO 19115, DCMI, DDMS, FGDC, EDS)
- Alliance M&S Standards Profile (NATO MSG)

Complement this foundation for M&S applications (RIEDP focus)

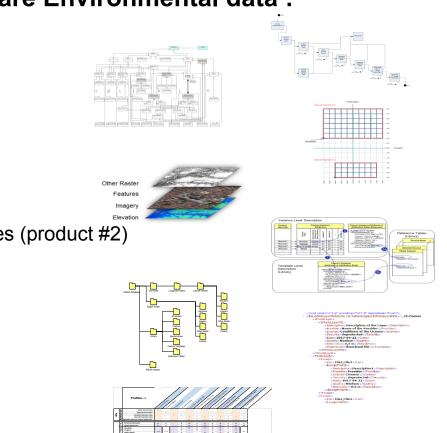
- Make use of "de-facto" standards from the Military and GIS communities
- Consider also video-game industry "de-facto" standards
- Develop additional elements to address M&S-specific needs



Summary

RIEDP provides what is needed to share Environmental data :

- A Reference Process Model
- A Reference Abstract Data Model
- A Spatial Reference Frame
- A List of Formats from the GIS and M&S worlds
- A Semantic through attributes and attribution rules (product #2)
- An Organization on the Media
- A Metadata structure
- A set of Profiles



RIEDP Presentation

19 July 2021

RIEDP and SEDRIS – Similarities and Differences

Commonalities

• Open Standard for Exchange of Environmental Data

Main specificities

- SEDRIS is designed to address all types of environmental data
- SEDRIS is not designed to describe the database generation process
- > SEDRIS defines a binary format (STF)
- > SEDRIS provides APIs and Tools

RIEDP and SEDRIS are complementary efforts

- RIEDP uses SEDRIS concepts, capabilities, and standards
 - RIEDP Reference Abstract Data Model (RADM)
 - Reference Frame
 - Attribution

- > RIEDP focuses on a subset and application-specific data
- RIEDP is designed to specifically address the database generation process
- > RIEDP relies on existing COTS formats
- > Use of RIEDP relies on existing COTS Software & Tools
- → Influenced by and similar to SEDRIS DRM
- \rightarrow SRM is used for position and orientation
- \rightarrow EDCS will be used (candidate) (Product # 2)



RIEDP and SEDRIS – Similarities and Differences (cont.)

Concept / Capability	RIEDP	SEDRIS
DB Generation Process	High level, but comprehensive	None
Data Model	Abstract at Concept Level; At Data Level dictated by formats	Explicit at Concept and Data Levels
Supported Format(s)	Popular GIS and sim formats (e.g., Shapefile, OpenFlight, GeoTIFF)	SEDRIS Transmittal Format (STF)
Volumetric Data (e.g., weather, ocean, space, CAT scan, etc.)	None	3D Volumes, + Time, + Multiple Attributes
Polymorphic Representations	Link from features to 3D models	Multiple forms of representation of same object, all fully related and integrated
Topology	None	Both for Features and Geometry
Data Organization / Hierarchy	Limited to fixed theme and hierarchy	Any combinations of 13 types: by theme, by time, by space partition, by LOD, by state, by classification,
Metadata	Specific	Specific
3D Models	Supported through the format	Fully supported
Animation	Supported through the format	Fully supported
Library	3D Models, Feature Templates, Textures, Reference Tables	Symbol, Sound/Audio, Color Table, Image, 3D Model, Data Table, Property Set Table
Profiles	12 use profiles	Limited

Take away

RIEDP

- Takes benefit of the lessons learnt from all initiatives
- Reuses and relies on existing standards (such as SEDRIS ISO/IEC standards and PNG ISO/IEC standard), as well as popular formats used in the community
- Represents the best common denominator by providing a Reference Process Model (RPM), a formal Reference Abstract Data Model (RADM), relying on use of existing Formats, specifying unique Profiles, and focusing on metadata and attribution semantics
- Does not impose internal solutions on producers
- Provides a common data sharing approach that relies on a formal abstract data model (RADM), along with specific metadata and attribution (Product #2)
- This allows the best sharing of data, independently from target applications implementation, with a current scope addressing static terrain and visual system data

Take away (cont.)

- RIEDP Product 1, Data Model Foundations, was published in 2018
- RIEDP Product 2, Detailed Feature Description, is under development and expected to be published in 2021, with following key topics being worked:
 - List of Features (and themes)
 - List of Attributes (including enumerants, applicable units, scale)
 - Feature-Attribute relationships
 - Attributions related to Material, Light, and Sensor characteristics for different user levels
 - Attributions related to database generation process





Thank you for your attention !

Any questions ?



 Backup slides contain additional information on requirements, data generation process, and future trends



RIEDP Presentation

19 July 2021

Environmental Data Requirements



Modeling and Simulation Requirements

Modeling and Simulation a very heterogeneous world

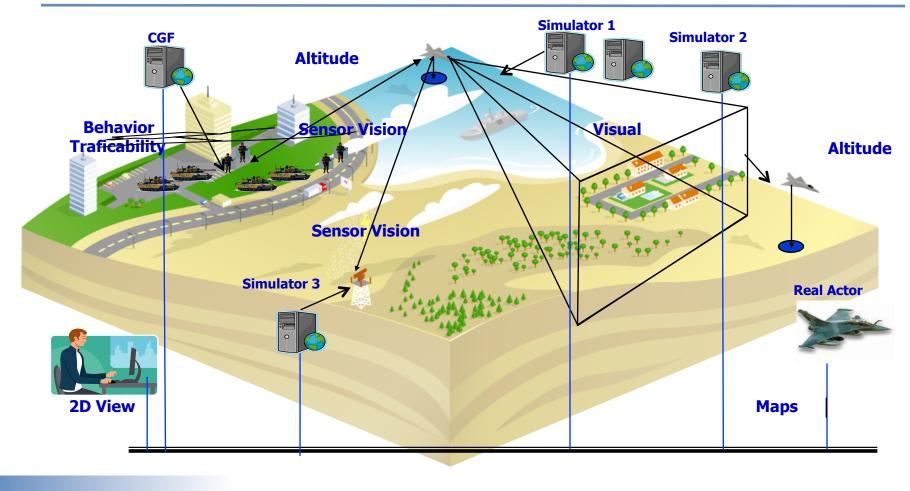
- Various Communities
 - Engineers & Military End-Users
 - Industry & MoDs
- Various Requirements
 - From Analysis to Training and Mission Rehearsal
- Large Range of Simulation Tools
 - L, V, C, and Combinations via Distributed Simulation
 - Based on Models from the Real World Phenomena
 - Networking with Information Systems

Standardized Representation(s) of the Environment must reflect and support this diversity





Various Systems and Participants



Environment Requirements for an Aircraft Simulator

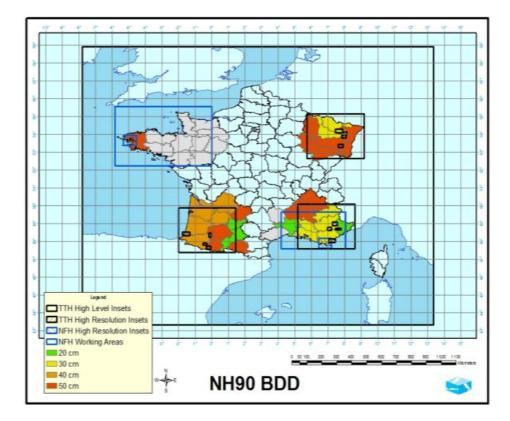


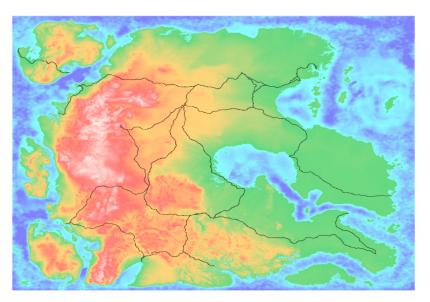


RIEDP Presentation

19 July 2021

Requirements / Large Areas






NATO "Missionland" 2000x2000 km



Requirements / Fidelity

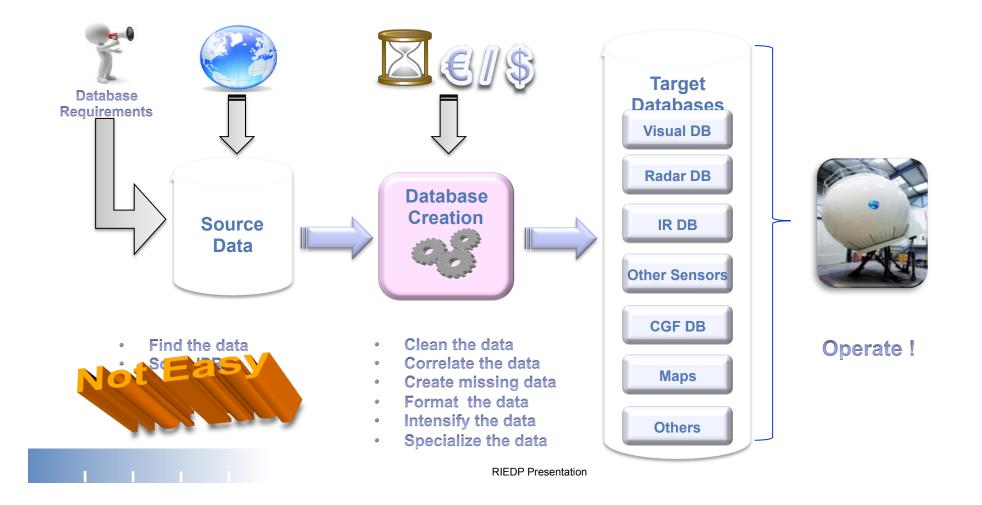


Requirements / Consistency

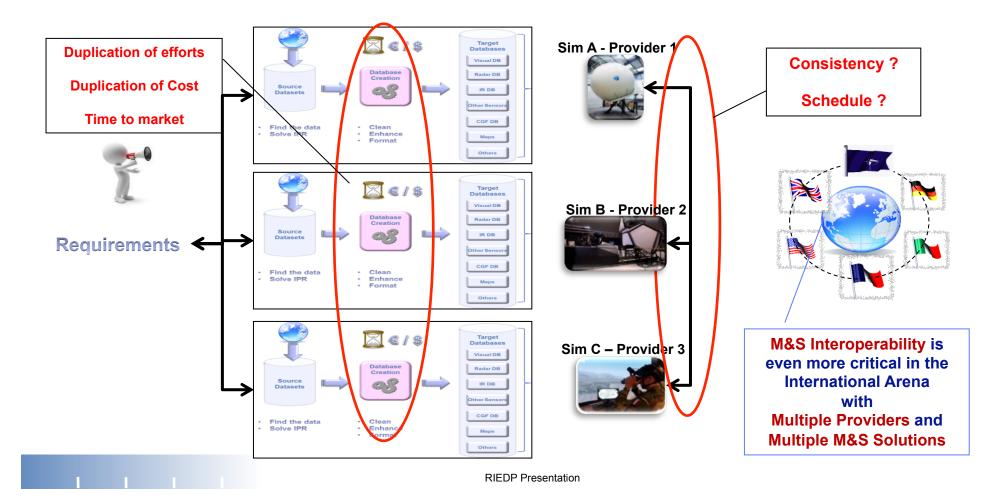




Building the Simulator Database



Additional issues for Distributed Simulation Reuse – Correlation – Interoperability



M&S Interoperability

What it is Not

- The same Product and associated Solutions for everyone
 - Does not work, certainly not in the international arena
 - Puts innovation at risk
 - What product to choose? Single solution sufficient ?

What it is

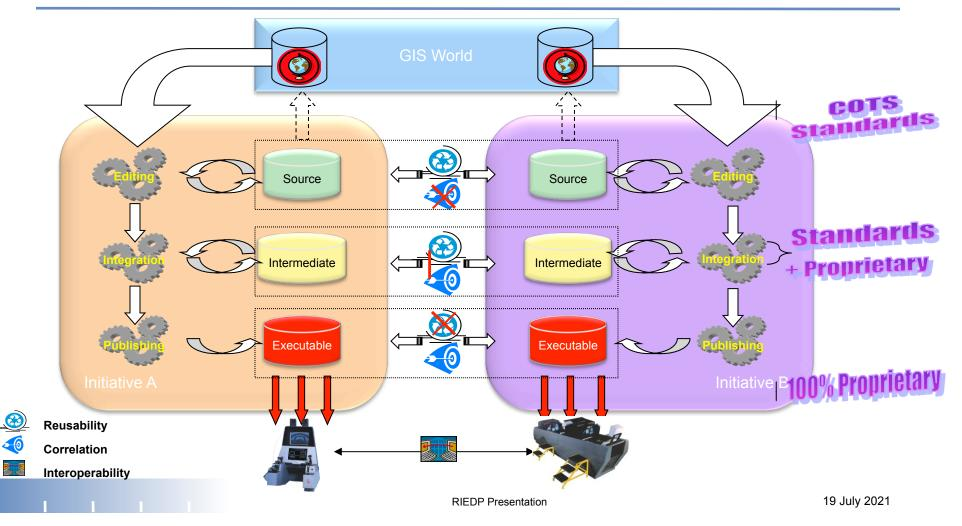
- Consistency in Modelling, associated Data and Semantics at Component Level
- Allowing Components to work together at System & System-of-Systems Levels
- Fostering Multiple-Provider Solutions (e.g. : I/ITSEC/OBW Federations)

Interoperability relies on Appropriate Standards

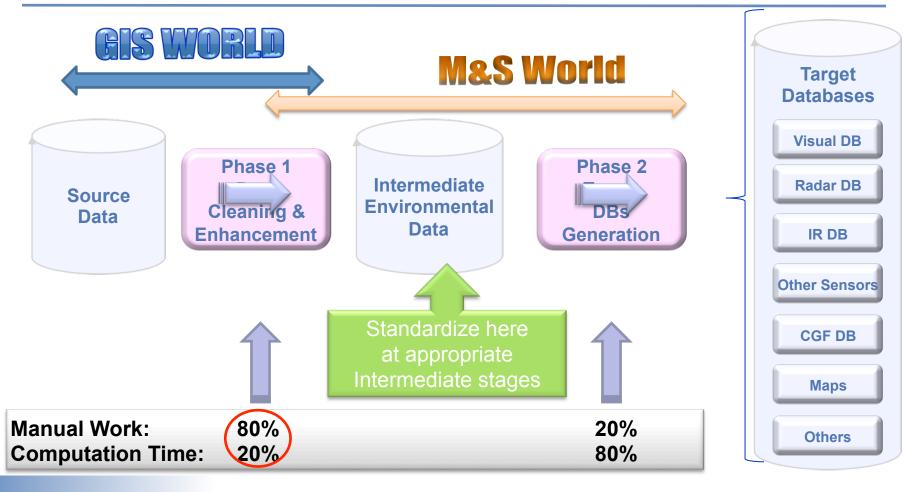
Database Creation Process and associated Issues



Generation Processes vs Correlation and Reuse



Data Transformation Process – Two main phases





- **DTED** : Military terrain elevation data format, Mil-PRF-89020B
- **DFAD** : Military vector format, SUPP1C2/3C, Edition2, Nov 1988 (obsolete)
- VMAP : Military vector format, Mil-V-89033
- **SHAPEFILE** : de-facto standard created by ESRI,
- **GEOTIFF** : Public format for Geo-referenced imagery
- GML : Public format from Open Geospatial Consortium
- KML : created by Keyhole, Inc, acquired by Google in 2004, standard OGC KML

Application to simulation

 Used for Altimetry (DTED), Features (SHAPEFILE) (roads, rivers and building positions), Georeferenced satellite imagery (GeoTiff).





GIS World

- Contributing to consistency between Simulators target applications
 - Visual System, CGF, …






Source Data Imagery Formats

- **BMP** : developed by Microsoft & IBM
- **ECW** : developed by Earth Resource Mapper
- JPEG : created by a WG in partnership with ISO & CEI
- JPEG 2000 : common standard from ISO & UIT-T, ref ISO/CEI 15444-1
- RGB : developed by Silicon Graphics Incorporated (SGI)
- **TIFF**[™] : developed by Adobe.

Application to simulation

Texture for Terrain or objects

43



© Copyright photo HARRIS

World of

Photography

Adding visual realism, without complex geometric models

Source Data - 3D Models

- **OpenFlight**[™] : created by MPI., now Presagis , de-facto standard
- COLLADA : created by Sony CE (PS3) as an interchange format for 3D interactive application, now Khronos Group
- VRML : Virtual Reality Modeling Language, ref ISO/IEC 14772-1 & -2
- X3D : ISO/IEC standard, Computer graphics and image processing Extensible 3D (X3D)

Application to simulation

Formats from 3D modelers (3DS ™, Maya ™, Creator ™, …)



Dedicated to 3D Objects Modeling for Visual Systems



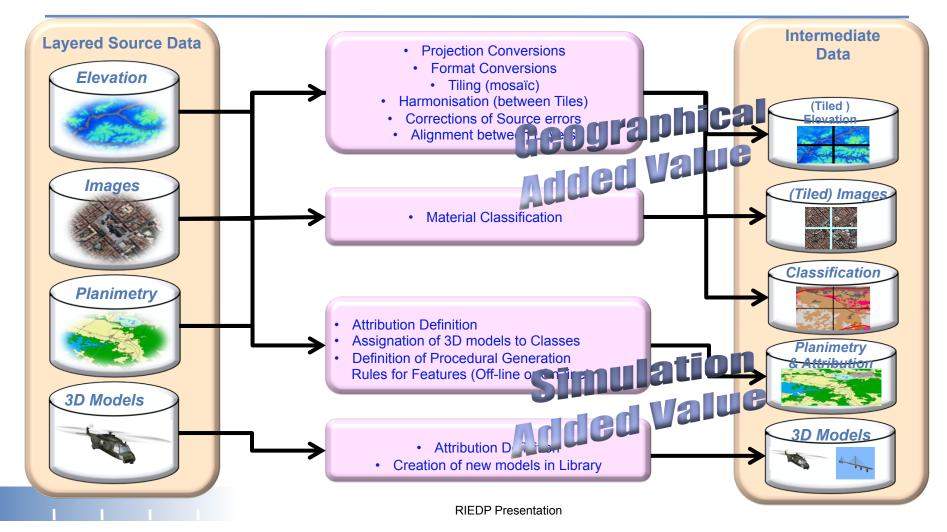
Worlds of Game and

Architecture

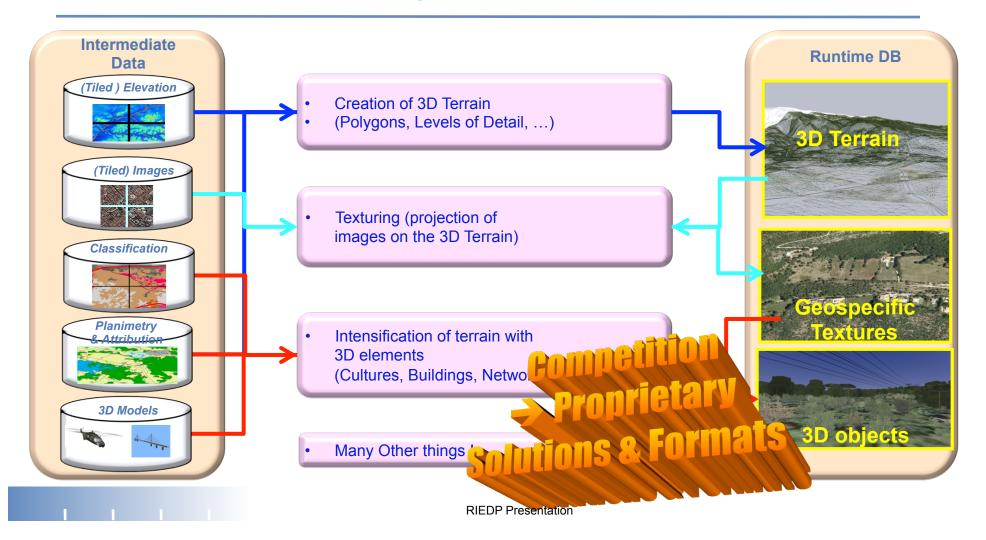
© Copyright photos catalogue POLYSIM

44

Phase1 : Generation of the Intermediate Data



Phase 2 : Generation of Target DBs



Future trends



Back to the Future

Major Trends in Geospatial Data

- Data in the Cloud
- Multi Source-Based (Crowd, UAV, ...)
- Impact of Regulations: IPR, Security, Quality

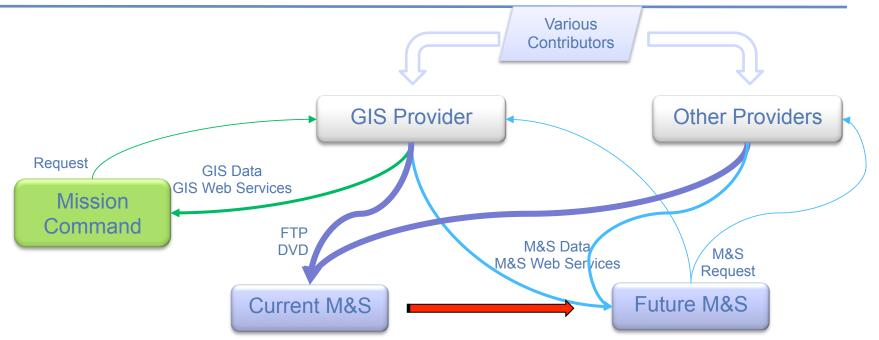
Key aspects

- The Cloud must become clever in order:
 - To allow Data Collection from non-Expert as well as Expert Contributors
 - To deliver the Data according to Various Consumers' individual needs
 - To take into account System of Systems Interoperability Requirements
- Consequence for M&S
 - M&S Requirements
 - Platform dependant
 - Leveraging Data & Tools from Geospatial and other COIs





Future Trends - Impact on M&S Better Environmental Data Sources



Current M&S Requirements

- GIS Data as is : Elevation, Vectors, Imagery
- Additional information (Sensors, ...) from other Providers
- Do not address details such as : Curbs, Door Knobs,
- Access to data : Downloading from servers (FTP)

Future Requirements

- M&S oriented Data: Cleaned, Aligned, Multispectral, Customized,
- Interested in details : Curbs, Door Knobs, Multi spectral
- Address Regulations Issues (IT Security, IPR, ..)
- M&S Oriented Web Services: Consistent, in realtime (?)

RIEDP Presentation

19 July 2021

Future Trends - Impact on M&S RIEDP contribution to MSaaS

M&S as a Service (MSaaS) for Environmental Data

- This is for mid-term Future
 - 10 years, may be less ?
- This requires appropriate standards
 - DataModel, Interface, Metadata, ...



RIEDP is paving the Way by establishing the Foundations allowing efficient sharing of Environmental Data

